# PORTRAYING FISHERIES AND ECOLOGICAL STATUS OF A MEDITERRANEAN LAKE

Dimitrios K. MOUTOPOULOS<sup>1\*</sup>, Olga PETRIKI<sup>2, 3</sup>, Alexis RAMFOS<sup>1</sup>, Maria Th. STOUMBOUDI<sup>2</sup>, Konstantinos I. STERGIOU<sup>2, 3</sup>, and Dimitra C. BOBORI<sup>3, 4</sup>

<sup>1</sup>Department of Animal Production, Fisheries and Aquaculture, University of Patras, Mesolonghi, Greece
<sup>2</sup>Institute of Marine Biological Resources and Inland Waters, Hellenic Centre for Marine Research, Anavyssos,
Attica, Greece

<sup>3</sup>Laboratory of Ichthyology, Department of Zoology, School of Biology, Aristotle University of Thessaloniki, Thessaloniki, Greece

<sup>4</sup>Management Body of Lakes Koronia-Volvi-Chalkidiki, Lagadas, Greece

Moutopoulos D.K., Petriki O., Ramfos A., Stoumboudi M.Th., Stergiou K.I., Bobori D.C. 2020. Portraying fisheries and ecological status of a Mediterranean lake. Acta Ichthyol. Piscat. 50 (1): 71–83.

**Background.** Gaps of knowledge in lentic systems and discrepancies in official fishery statistics biased fisheries state and inhibits the development of conservation strategies. For that reason the integration of conventional (official data from fisheries landings) and unconventional (fishermen knowledge) sources of data, accompanied with the use of historical archives will outline the framework of the monitoring of freshwater resources. The presently reported study integrated local ecological knowledge of fishers, historical data, field surveys and scientific data to present better management options for a Mediterranean lentic system (Volvi Lake, northern Greece).

**Materials and methods.** On-the-spot interviews were conducted with the professional fishers of Volvi Lake (northern Greece) in parallel with field surveys of environmental parameters during 2014–2015 and complemented with archival freshwater-related information.

**Results.** The results of the presently reported study point to commercial fisheries as a declining activity, with little scope for a future, due to internal and external threats. This diagnostic can probably be generalized beyond the case study to other freshwater ecosystems in Europe, where decreasing fisheries productivity due to overfishing, habitat loss, and pollution, coupled with low economic productivity has led to an increased marginalisation of freshwater fisheries.

**Conclusion.** The reported difficulties of freshwater fisheries could be bypassed through creation of fishers' typology regarding their dependence on fisheries. Upgrading the methodological approach followed by the official reporting system in freshwaters might also facilitate the fulfilment of the requirements of the EU Water Framework Directive.

Keywords: fisheries typology, expert judgement, long-term changes, anoxia, Volvi Lake, Greece

# INTRODUCTION

European lakes constitute an important part of the European natural heritage and comprise economic drivers for the local communities. However, the anthropogenic pressures imposed on their catchment areas, including habitat loss and degradation, species invasions, pollution, climate change, and over-exploitation of the resources (Freyhof and Brooks 2011, Arthington et al. 2016, Markovic et al. 2017), trigger environmental concerns regarding the sustainability of the fisheries they support.

Although the managerial measures developed for the European lakes (Anonymous 2000) target a good conservation status (Hering et al. 2010), catch and effort data of the freshwater fisheries statistics are often poor and/or under-estimated due to the misreported or/and non-declared catches provided by fishers, as well as due to illegal fishery (Bobori and Economidis 2006).

DOI: 10.3750/AIEP/02773

In the absence of data, unconventional data sources, such as fishers' ecological knowledge and historical archive material are increasingly being used to fulfil long-term gaps

<sup>\*</sup> Correspondence: Dr Dimitrios K. Moutopoulos, University of Patras, Department of Animal Production, Fisheries and Aquaculture, NeaKtiria, 30200, Mesolonghi, Greece, phone: +30 26310 58202, e-mail: (DKM) dmoutopo@teimes.gr, (OP) opetriki@hcmr.gr, (AR) ramfos@teimes.gr, (MThS) mstoum@hcmr.gr, (KIS) kstergio@hcmr.gr, (DCB) bobori@bio.auth.gr. ORCID: (DKM) 0000-0001-5873-9893, (OP) 0000-0002-9745-8389, (AR) 0000-0001-5916-0509, (KIS) 0000-0002-6039-3585, (DCB) 0000-0003-0414-5963.

and to expand baselines (Eckert et al. 2018, Giovos et al. 2019, Tiralongo et al. 2019). Despite its potential biases (Thurstan et al. 2016), fishers' ecological knowledge, which represents a lifetime of accumulated ecological observations, is used as a source of complementary empirical data in marine and freshwater environments (for review see Hind 2015) and offers the opportunity to preserve local knowledge of previously abundant and/or ecologically important species. Historical retrospective can be complementary used to validate scientific knowledge and empower scientists and managers on better ecosystem management (Sáenz-Arroyo et al. 2005). This mixture of methodologies has already been successfully applied for assessing cod spawning grounds (DeCelles et al. 2017), changes in fish diversity (Rosa et al. 2014), and conservation threats to vulnerable reef fish species (Castellanos-Galindo et al. 2011) in marine and lagoon ecosystems. However, such studies are generally lacking for European (Prespa Lake: Catsadorakis et al. 2018, Greek freshwaters: Perdikaris et al. 2017) and worldwide (Hallwass et al. 2013, Leeney and Poncelet 2016) inland aquatic ecosystems. For instance, in the Brazilian Amazon, data originating from local fishers' knowledge confirmed changes in the abundance of several fish species after the construction of a local dam (Hallwass et al. 2013).

In the presently reported study, an exhaustive gathering of environmental, biological, and historical data, complemented with interviews with active professional fishers was used to portray fisheries and environmental status of the second largest natural lake in Greece (Volvi Lake, northern Greece). Volvi Lake has rich fish fauna (21 native fish species have been reported in the lake's catchment) (Bobori and Psaltopoulou 2012), which it supports a long-standing traditional fishery and a large fisheries-dependent community. Critical issues of the study were to: (a) describe the profile of inland fishers, (b) identify where fisheries' management has seen increasing discord between user groups and managers, (c) describe the ecological status of the lake, and (d) extend baseline of historical fisheries data. These issues fulfil one of the requirements of the EU Water Framework Directive (Anonymous 2000) for defining reference conditions in freshwater systems based on a combination of conventional and non-conventional monitoring methods (Voulvoulis et al. 2017), such as expert judgement and historical information to improve fisheries management.

#### MATERIALS AND METHODS

Study area. Volvi Lake (northern Greece) (Fig. 1) is the second-largest natural lake in Greece (surface area: 68 km², mean depth: 13.5 m, maximum depth: 23.5 m) and together with the adjacent Koronia Lake is part of a National Wetland Park of international significance (Ramsar Convention). It is also included in the NATURA 2000 network and protected under the Directives 2009/147 (Anonymous 2010) and 92/43 (Anonymous 1992). Lake's water quality and the trophic status and food web are affected by various anthropogenic pressures, i.e., agricultural runoff, animal husbandry effluents (Gantidis et al. 2007), and the accidental or deliberate introduction of non-native fish species (Bobori and Economidis 2006, Bobori et al. 2019).

Interviews. The on-the-spot interview survey was conducted during August—October 2014 targeting on the local professional fishers operating in Volvi Lake. Contact details of the licensed fishers were provided by the local fishery office, which is responsible for issuing fishing licences and monitoring the fishing activity in the lake. The interviews were carried out privately (as one-to-one sessions, to prevent influences by others, especially by the fisherman's colleagues), in Greek by one person, ensuring that questions were presented identically to minimize sampling bias, and they took place around the fishers' mooring/landing sites and frequently on board of their own vessel.

In total, 74 licensed professional fishers (65 men and 9 women) operated in Volvi Lake and owned 65 licensed fishing vessels, according to the records provided by the local fishery office. Efforts were made to interview all the licensed fishers and the spotted illegal ones. Before starting the interview, fishers were informed that their participation was optional and their personal data would remain confidential.

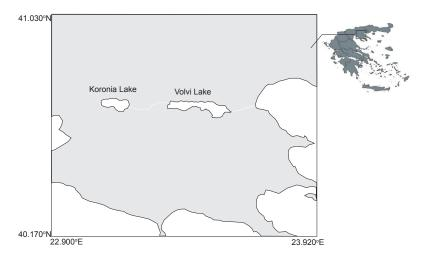


Fig. 1. The studied Volvi Lake (northern Greece)

Fishers were asked about issues related to (a) fishing operation, (b) problems faced on operational and marketing issues, and (c) demographic features. It should be noted that questionnaires were designed to be compatible with those used in socio-economic surveys conducted in other Greek lakes (Roussi-Dimitriou et al. 1997) and coastal waters (Tzanatos 2006), to facilitate comparisons.

**Ecological state.** Abiotic (e.g., temperature O, concentrations) as well as biotic (e.g., chlorophyll a concentrations) parameters were estimated based on a seasonal monitoring fieldwork, which covered an extensive network of sampling sites throughout the entire lake and conducted from October 2014 to August 2015 (see Moutopoulos et al. 2018 for more sampling details). Temperature and dissolved oxygen were measured across the water column (HACHQ40D instrument) to determine the thermal profile of the water column and the presence of hypoxic/anoxic layers in the water column. Phytoplankton biomass was estimated by samples taken at the depth 2 m. Seasonal chlorophyll a concentrations were determined spectrophotometrically (Strickland and Parsons 1972). Estimation of phytoplankton biomass was performed assuming the euphotic layer of 10 m, carbon to chlorophyll a ratio of 40 and carbon to phytoplankton wet weight ratio of 0.1, according to Jones (1979).

**Historical perspective.** A thorough search was conducted in archives to collect information (i.e., scientific literature, bulletins, theses, record books, and magazines) on Greek freshwater fisheries from the early 20th century. The development of datasets included digitisation (from paper copies), quality control of the digitisation process, taxonomic and geographic standardisation, data integration, and graphical analysis.

In Greece, the monitoring of inland fisheries statistics was firstly established in 1928 by the General Statistical Service of Greece (GSSG, now Hellenic Statistical Authority). Catches per species for Volvi Lake during 1928-1939 were estimated by the ratio of Volvi catches' for all species combined reported in 1939 (Ananiadis 1948) to total catches of northern Greece (Anonymous 1934-1940) and then, this ratio was multiplied by the annual catches reported for 1928-1939 for all lakes and species combined reported from northern Greece (Anonymous 1934–1940). Catches per species for the period 1928– 1939 were estimated from the species composition data reported for the study lake during 1947-1949 (Tsakakis 1950) assuming that the species composition pattern in post-war years has not changed when compared with the pre-war ones, because fishing intensity remained almost stable in terms of number of fishers/vessels and gears used (Anonymous 1934–1939, Tsakakis 1950).

Organised inland fishery during 1940–1945 was non operational due to the Second World War, whereas during 1946–1960 only sparse catch data for the Greek freshwater systems had been published (Serbetis 1948, Tsakakis 1950). Landing data for Volvi Lake were available for the 1946–1948 period, whereas: (a) for the year 1949 total catches were estimated from the landing per surface area provided by Tsakakis (1950) (i.e., 4–8 kg·km<sup>-2</sup>), (b) for the period

1950–1955 data were estimated based on the ratio of the Volvi catches' to the total northern Greek inland catches reported by Tsakakis (1950) for the year 1948 (19.4%) and (c) for the period 1956–1960 landing data were estimated based on the ratio of Volvi catches' in 1961 to the total Greek inland catches in the same year, which was reported by FAO. During 1961–2016 annual species catches from Volvi Lake were reported by the local fishery office.

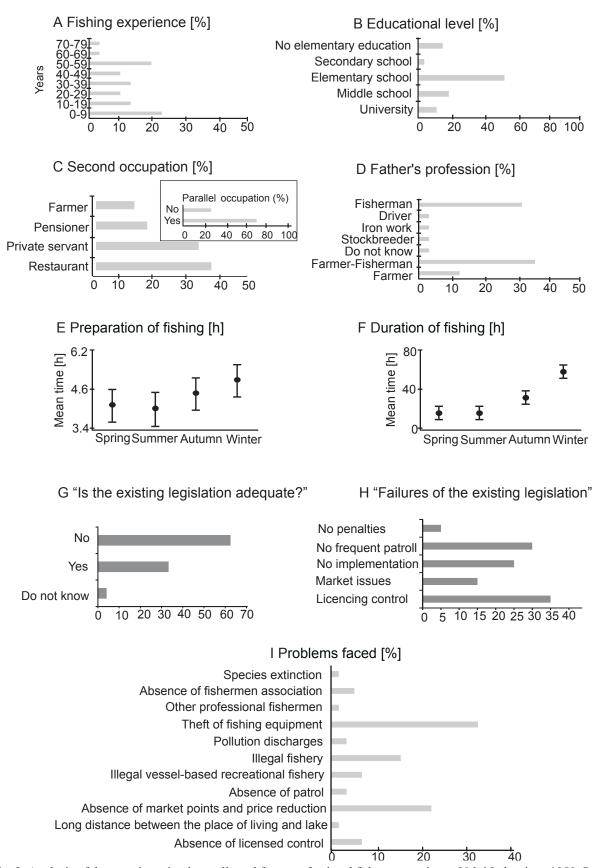
**Data analysis.** Descriptive statistics were applied, providing percentage contribution, mean and standard deviation (SD) values of several resulting parameters. Comparisons were performed using one- and two-way ANOVA parametric tests. Whenever a significant difference was detected (P < 0.05), a Tukey post-hoc pairwise comparison test was used to detect the responsible factors (Zar 2010).

# **RESULTS**

Socio-economic features and fishing typology of lake fisheries. In total, 29 out of the 74 licensed fishers participated in the survey, whereas six out of 74 stated that they have stopped fishing, due to serious health problems. The remaining registered fishers refused to participate and stated that they were occasionally engaged in fisheries, especially during winter, holding a professional fishing license only for subsistence purposes. Unlicensed fishers operating in the lake were also identified (approximately 15 persons), but they refused to be interviewed. More than 60% of the interviewed fishers were older than 60 years, with high fishing experience (>25 years) (Fig. 2A), but with only primary educational level (Fig. 2B). Less than 1/3 of the interviewed fishers (27.6%) were fully dependent on the fishery, whereas the others were mostly retirees or farmers (Fig. 2C). A high percentage of the interviewed fishers (72.8%) stated that their father was engaged either exclusively or occasionally in fisheries (combined with other agricultural activities) (Fig. 2D), while almost 90% have one or more children, but almost 25% of them were engaged in the fishery.

Fishing vessels were characterized by small length (48.3% < 4.5 m) with a mean length of  $4.6 \pm 0.8 \text{ m}$  SD) and low engine horsepower (48.3% < 7.35 kW with a mean of  $7.0 \pm 2.4$  kW). The preparation time of fishing trial fluctuated around 4.5 h, irrespectively of the season (ANOVA; F = 0.69, P > 0.05) (Fig. 2E), whereas, the duration of fishing was significantly (ANOVA; F = 39.27, P < 0.05) higher in winter and autumn, exceeding 48 and 24 h, respectively (Fig. 2F). Significantly (post-hoc Tukey test: P < 0.05) higher fishing activity and catches were attained during winter (Table 1) with half of the catches being represented by Carassius gibelio (Bloch, 1782) and to a lesser extent by Perca fluviatilis Linnaeus, 1758, Cyprinus carpio Linnaeus, 1758, and Abramis brama (Linnaeus, 1758) (Table 2). Discards contributed less than 1% in the catches (Table 2).

Vast majority of the fishers (91.4%; Table 3) are using benthic gillnets all year round, whereas other fishing gears were also used for specific species-season combinations; pelagic nets for catching *Alosa macedonica* (Vinciguerra,



**Fig. 2.** Analysis of the questionnaire data collected from professional fishers operating at Volvi Lake since 1950; Profile of professional fishers (**A–D**), time for fishing preparation (**E**), fishing duration (**F**), critical reception of the existing legislation (**G**), detailed breakeout of the current legislation failures (**H**), and problems faced by the fishers (**I**)

1921) and *C. carpio*, longlines for *C. carpio* from spring to autumn and in few cases trammel nets for *P. fluviatilis*. More than half of the interviewed fishers (56.7%) sold their fish in the retail market except for *C. gibelio*, of which the vast majority of the catches is directed to wholesales.

Catch per fishing days (expressed in days kg · day<sup>-1</sup>) differed significantly both by season and fisher's category, with the effect of fisher's category being more intense than a season (two-way ANOVA;  $F_{\rm category}=35.8~{\rm vs.}$   $F_{\rm season}=10.8$ ). Fishers were categorized into two groups; regularly operating (34%) and irregularly operating (Table 1). In fact, the regularly operating professionals caught slightly more than 80% of the lake's annual fisheries

catches and were operating on average 195.6 days per year, fishing approximately every second day, regardless of the season and in some cases, especially in autumn and winter, they fished daily. On the contrary, irregularly operating fishers exhibited the lowest fishing activity in the spring and summer (fewer than 3–6 days per month), and the highest during autumn and winter (Table 1). Regularly operating fishers used a wider range of mesh sizes of benthic gillnets; apart from the generalized use of benthic gillnets with mesh sizes from 26 mm to 100 mm, they also used longlines (hook of No. 7), pelagic and trammel nets. On the other hand, irregularly operating fishers used only benthic gillnets with mesh sizes from 38 to 80 mm.

Table 1
The principal catch parameters of the fishery in Volvi Lake based on interviews conducted with the professional fishermen within 2014–2015

Damandan	Sp	ring	Sum	mer	Aut	umn	Wi	nter	An	nual
Parameter	Mean	±SD	Mean	±SD	Mean	±SD	Mean	±SD	Mean	±SD
All fishers									,	
Total catch [kg]	161	65.0 <sup>b</sup>	898	1.0ª	1666	50.0 <sup>b</sup>	408	16.5°	826	23.5
Catch per fisher [kg]	557.4a	848.3	309.7ª	391.8	574.5ª	977.8	1407.5b	2847.0	2849.1	4416.7
Number of fishing days	13.7a	9.4	33.2b	28.3	40.7bb	27.0	44.4 <sup>b</sup>	25.8	122.2	82.0
Regularly operating fishers										
Total catch [kg]	138	01.0	678	31.0	127	20.0	365	0.00	698	$02.0^{1}$
Catch per fisher [kg]	1380.1	1037.6	6781.1	477.7	1272.0	1454.0	3650.0	4079.0	6980.21	5616.5
Number of fishing days	22.5	8.6	57.7	29.7	61.3	31.0	66.0	23.7	195.6 <sup>1</sup>	93.5
Irregularly operating fishers	5									
Total catch [kg]	230	54.0	220	0.0	394	10.0	43	16.5	128	$20.5^{2}$
Catch per fisher [kg]	124.4	84.0	115.8	97.7	207.4	132.7	227.2	156.7	$674.8^{2}$	318.1
Number of fishing days	8.1	4.5	17.4	11.6	30.9	18.8	33.0	19.0	$83.6^{2}$	39.1

SD = standard deviation; Superscript letters and numbers indicate significantly (Tukey post-hoc test P < 0.05) different groups; a < b and 1 < 2.

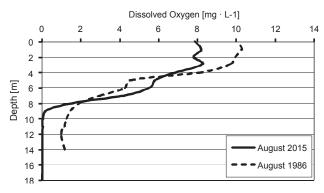
Table 2
Seasonal percentage (%) contribution of commercial and discarded catches per season and species for all species combined caught in Volvi Lake

Species name	Spring	Summer	Autumn	Winter
Commercial species				
Cyprinus carpio	12.3	32.4	14.3	5.2
Abramis brama	21.2	10.4	8.4	6.9
Alosa macedonica	4.8	6.5		0.4
Perca fluviatilis	16.2	43.6	24.8	8.1
Carassius gibelio	37.3	5.3	43.7	70.0
Rutilus rutilus	7.2	1.2	8.0	8.6
Esox lucius	0.5	0.6	0.5	0.8
Anguilla anguilla	0.6		0.3	
Discarded species				
Lepomis gibbosus	36.8	66.0	100.0	100.0
Abramis brama	52.6			
Alosa macedonica	10.5			
Carassius gibelio		34.0		
Contribution, all species combined				
Landings	98.7	98.1	99.5	99.9
Discards	1.3	1.9	0.5	0.1
Catches	19.2	10.1	20.3	50.4

Bold type indicates the highest values.

Almost two thirds of the respondents (62.5%) considered that the existing legislation in inland systems was not adequate (Fig. 2G) with the main reason for that the "Absence of control in licensing system" (35%) and the "Inefficient patrolling from the port authorities" (30%) (Fig. 2H). Apart from the legislative issues, the most common problems encountered by the interviewed fishers were "The theft of their equipment" (32.2%), the "Absence of market points and price reduction" (22.0%) and "Illegal fishing" (15.3%) (Fig. 2I). Almost 75% of the interviewed fishers considered that there was a problem with the invasive species, specifically the introduction and population increase of Lepomis gibbosus (Linnaeus, 1758) (72.7%) and to a lesser extent of *C. gibelio* (27.3%). Approximately 2/3 of the fishers disagreed with the existing legislation (66.7%), with a vast majority of them (90%) stated that increasing the fishing patrol is necessary. Lake's ecological state. The water column in the lake is thermally structured during summer and appears quite uniform from the surface to the bottom throughout the rest of the year (Fig. 3). Chlorophyll a fluctuated between 2.6 and 20.2 mg · L<sup>-1</sup> (with the mean seasonal values ranging from 8.6 mg · L<sup>-1</sup>, in January, to 13.7 mg · L<sup>-1</sup>, in May). These values were in close agreement with the corresponding ones estimated by Moustaka-Gouni (1988) in August 1986 (6-28 mg · L<sup>-1</sup>) (Fig. 3). A significant part of the lake volume area was strongly influenced by the presence of hypoxic/anoxic conditions (Table 4). Dissolved O<sub>2</sub> exhibited a high concentration in epilimnion throughout the year, whereas below the thermocline, hypoxic ( $<2 \text{ mg} \cdot \text{L}^{-1}$ ) and anoxic ( $<0.5 \text{ mg} \cdot \text{L}^{-1}$ ) conditions occurred especially between July and August (Table 4). Low O, concentrations were observed near the bottom during spring and autumn, whereas in the winter the water column was sufficiently oxygenated.

**Historical evolution of fisheries catches and human impacts.** The annual catch in Volvi Lake during 1928–1939 fluctuated around a mean value of 559 t with a minimum of 403 t (in 1935) and a maximum of 741 t (in



**Fig. 3.** Comparison of O<sub>2</sub> concentration values in the water column of Volvi Lake between August 1986 (Moustaka-Gouni 1988) and August 2015 (presently reported study

1932) (Fig. 4A). The species that cumulatively contributed more than 70% in the total catches were C. carpio (34.9%) and Rutilus rutilus (Linnaeus, 1758) (25.6%), followed to a lesser extent by A. macedonica (10.4%). During the Second World War (1940-1945) organised inland fisheries had been limited and only after 1948 the catches approached their pre-war stage (513 t) (Fig. 4A) with C. carpio (41.0%) and R. rutilus (40.0%) being the most abundant species (Fig. 4B). Catches were maintained around 500 t during 1961-1971, whereas afterward they exhibited a downward spiral to a minimum of 10 t in 2007 and since then, catches slightly increased up to 33.9 t. Table 5 integrated human impacts on the lake's ecosystem, its fisheries, and surrounding systems from the first report of actions in the lake (1926) till 2019. These issues are discussed in the next section and are complemented with potential explanations for the observed status of the ecosystem and its fish resources.

#### **DISCUSSION**

The integration of the information derived from fishers' ecological knowledge, historical archives, and ecological data sheds light on the role of a local freshwater fishery in a data-deficient system and leads to better evaluation of the management policies.

Table 3
Seasonal percentage (%) usage of fishing gears in relation to season and sizes used in Volvi Lake

_	Mesh size	Percen	tage usage	e of fishin	g gears
Gear	or hook No.	Spring	Summer	Autumn	Winter
Benthic gillnets	22–28	9.4	3.6	10.3	11.1
Benthic gillnets	28–45	28.1	25.0	17.2	14.8
Benthic gillnets	50-100	56.3	50.0	65.5	74.1
Pelagic nets	65-100	0.0	7.1	0.0	0.0
Trammel nets	60	0.0	3.6	0.0	0.0
Longlines	7	6.3	10.7	6.9	0.0

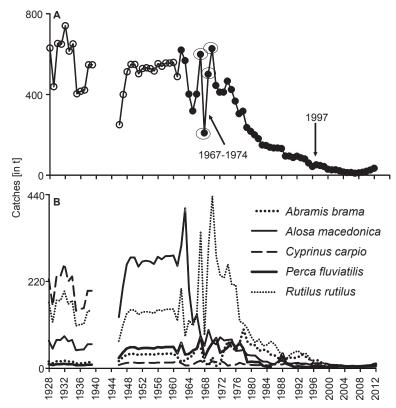
Mesh size in knot to knot bar length, [mm]

Table 4

Percentages of bottom surface and water volume of the lake affected by hypoxic conditions (oxygen levels below  $2 \text{ mg} \cdot L^{-1}$ ) during the study period and percentages of fishing activity allocation (% of total fishing days) in the deep parts of the lake

Parameter	October 2014	January 2015	May 2015	August 2015
Bottom surface	32%	0%	51%	76%
Water volume	5%	0%	12%	54%
Fishing activity	31%	34%	10%	25%

<sup>\*</sup> Kleanthidis P.K. 2002. Biologia tis anaparagogis, trophikes sinithies kai dinamiki plithismou tou endimikou psariou *Alosa macedonica* (Vinciguerra, 1921) tis limnis Bolvis. [Biology of the reproduction, feeding habits and population dynamics of the endemic fish species *Alosa macedonica* (Vinciguerra, 1921) of the Volvi Lake.] PhD Thesis, Aristotle University of Thessaloniki, Greece. [In Greek.]



**Fig. 4.** (**A**) Annual catches in Volvi Lake within 1928–2012; open circles indicated reconstructed fisheries data (see Materials and methods) and solid circles indicated data reported by the local fishery office, (**B**) species catches for the most abundant species caught in the Volvi Lake, 1929–2012; arrows and circles indicate periods when severe socioeconomic and ecological issues occurred

Linking lake's ecology with fisheries knowledge. Volvi Lake is a mesotrophic to eutrophic lake and nowadays its trophic level appeared quite stable, similarly with the physicochemical trends (i.e., temperature and oxygen) depicted during the last 30 years (Moustaka-Gouni 1988, Zarfdjian et al. 1990). An important feature of the lake is that a significant part of the lake was strongly influenced by the presence of hypoxic/anoxic conditions (Fig. 3B), particularly below 14 m, during May-August. In contrast, during October-April, the hypoxia at the bottom is gradually decreasing and almost all the bottom surface and water volume of the lake were adequately oxygenated because of the mixing of the lake. Even though the period of the appearance of hypoxic/anoxic condition was stable during the last 30 years, based on dissolved O<sub>2</sub> estimations (Fig. 3), hypoxic and/or anoxic spatial/temporal conditions at the bottom are associated with the lake's nutritional status and is an indicator of ecological degradation of the lake (Wetzel 2001). Habitat reduction and the loss of fauna, both caused by hypoxia (Vanderploeg et al. 2009) had a major impact on the benthic fauna that supports the main diet of lake species. For instance, Chironomidae species, which represent the main diet of C. carpio and A. brama (see Bobori et al. 2013), were six-fold reduced during summer (Zarfdjian et al. 1990), when the abovementioned fish species were mostly spawning. In contrast, R. rutilus, whose catches are maintained at higher levels than those of C. carpio and A. brama, outcompete A. brama for bivalves and appears to be more effective

feeder than the latter (Bobori et al. 2013) and thus more resistant to anoxic conditions. Other species such as *Alburnus alburnus* (Linnaeus, 1758) and *A. macedonica* adapts a more flexible strategy to overcome the seasonal anoxic expansion either by presenting multiple spawning strategies (Attou and Arab 2019) or by migrating to the perimetry of the lake and to the upper 8-m deep water layer during summer (Kleanthidis unpublished\*), respectively.

A notable point is also the strong matching between fishers' spatial expansion and the extent of non-hypoxic areas during summer. Low dissolved O2 incidents strongly affected fish spatial distribution and reduced the operational capacity of the fishers by limiting their effective area (see Table 4). In fact, during autumn-winter period fishing operations were spread in the lake area and down to the depth of 20 m, whereas in contrast, during spring-summer period fishing operations were distributed in the perimeter of the lake and not below 6-7 m (see Table 4). This phenomenon was also confirmed by fishers that stated a reduction in their fishing intensity in summer compared to that during winter (see Table 4). The seasonal fishing ban during April and May, imposed for protecting fish species' reproduction, also reduces fishing trials during spring when compared with summer, but depicted higher catches than summer, possibly due to an increased effort before the ban to counterbalance economic loses.

Causes of fishery degradation. Fisheries catches during the last 90 years represented a continuously declining trend that might be associated with the combined effect

Table 5

Main socio-economic and political events that took place in Volvi Lake, Greece, from the early 20th century

1926 Ecolog 1932 Ecolog 1945–1955 Fishing 1952 Market 1953–1970 Ecolog	in down dotion		Manual: 4: 10061
	Ecological uegladation	Construction of communication channel between Koronia and Volvi lakes	Mourkidis 19000
	Ecological degradation	Water level reduction by 1 m	
	Fishing effort	Modernisation of almost 20% of freshwater fishing vessels in Greece	Moutopoulos and Stergiou 2011
	Marketing issues	Price reduction of freshwater fishes	Ananiadis 1968
	Ecological degradation	10-% reduction of water surface (from 75 km <sup>2</sup> to 68 km <sup>2</sup> )	Mourkidis 1986a
	Fishing effort	Beach seine net ban	Mourkidis 1986b
1950–1962		Engines gradually installed in almost all fishing vessels	
1963–1965		Replacement of cotton nets with nylon ones; increase of net setting time from 12 h to 2-3 days	Vogiatzis et al. 1983
1962 Species	Species introduction	Migration of Carassius gibelio from adjacent Koronia Lake	Vogiatzis et al. 1983
1963 Ecolog	Ecological degradation	Algal bloom	Sinis unpublished1*
1965 Ecolog	Ecological degradation	Algal bloom	Sinis unpublished*
1966 Ecolog	Ecological degradation	Eutrophication revealed by first study performed	Mourkidis 1986b
1966 Ecolog	Ecological degradation	Small dam construction on communication channel with sea	
1976 Market	Marketing issues	Export of Alburnus alburnus and Rutilus rutilus to Yugoslavia	Fishing 1974
1977 Ecolog	Ecological degradation	Algal bloom	Sinis unpublished*
	Ecological degradation	Anoxic layers below 14 m	Mourkidis et al. 1978
1980 Fishing	Fishing effort	Increase of minimum net mesh size from 10 mm to 15 mm	Vogiatzis et al. 1983
1986 Species	Species introduction	Introduction of Silurus aristotelis	Sinis unpublished*
1985 Official	Official stocking	Stocking with Perca fluviatilis	Economidis et al. 2000
1985		Stocking with Esox lucius	Vogiatzis et al. 1983
1986		Stocking with Mugil cephalus	Economidis et al. 2000
1992		Stocking with Cyprinus carpio	
1994		Stocking with Cyprinus carpio	
1995		Stocking with Cyprinus carpio	
2000		Stocking with Perca fluviatilis	
2007		Stocking with Cyprinus carpio	Presently reported study
2000 Market	Marketing issues	Export of <i>Perca fluviatilis</i> to France	Presently reported study
2010–2016		Export of Carassius gibelio to other Balkan countries	

\* Kleanthidis P.K. 2002. Biologia its anaparagogis, trophikes sinithies kai dinamiki plithismou tou endimikou psariou Alosa macedonica (Vinciguerra, 1921) tis limnis Bolvis. [Biology of the reproduction, feeding habits and population dynamics of the endemic fish species Alosa macedonica (Vinciguerra, 1921) of the Volvi Lake.] PhD Thesis, Aristotle University of Thessaloniki, Greece. [In Greek.]

of: (a) overfishing, (b) habitat and water degradation, (c) species invasion from accidental introductions, and (d) inter-specific competition.

Intensive fishing of the lake has been observed since the early years of the 20th century (the mid-1920s and 1930s). Professional fishers used low selective gears, such as beach seines and gillnets with small mesh sizes (from 22 mm to 28 mm) that resulted in high discards (Tsakakis 1950). After the Second World War, the lake has been intensively fished by a larger number of fishers than afterward (150 in 1960: Ananiadis 1968 vs. 74 nowadays). Although the technical characteristics of the vessel length did not considerably change (up to 7 m) during the last 50 years, the fishing effort was increased due to changes in the fishing gears. Since early 1960s fishers replaced the cotton-made nets with nylon ones (Vogiatzis et al. 1983), which exhibit lower visibility in the water and are more resilient to decay allowing, thus, the fishers to leave their nets for a longer time in the water (up to three days during winter). An increase of fishing pressure on lake's fish resources was also observed at the late 1990s after the collapse of the fisheries of the adjacent Koronia Lake and the translocation of the entire professional fishing fleet to Volvi lake after 1997 (Fig. 1).

Habitat and water degradation also negatively impacted the species reproductive success due to the reduction of their reproductive hot-spots. The exponential increase of the standard of living in Greece, the subsequent increase of population, and the organization of the agricultural section after the Second World War (Chouliariakis 1988) considerably increased the pressure on lake ecosystems. In fact, the escalation of the agricultural runoff (42%–48% of the total discharges: Mourkidis 1986a), animal husbandry effluents, and untreated communal wastewater containing detergents have worsened the water quality of the lake and its surrounding streams during the last 60 years (Kaiserili et al. 2002). These incidents might be responsible for the occurrence of algal bloom phenomena, firstly observed during the mid-1960s (Table 5) that severely affected fish survival, especially immature ones (Gordon et al. 2005). The excessive drilling for water due to irrigation at the peak of species reproductive period (spring-summer) also impacted on the stocks by reducing their critical habitats, especially for species that lay their eggs over aquatic plants and shallow submerged vegetation (i.e., C. carpio, Esox lucius Linnaeus, 1758, P. fluviatilis) (see Froese and Pauly 2019). Construction of dams also restricted the upward migration of diadromous fish species, such as Anguilla anguilla (Linnaeus, 1758) and Mugil cephalus Linnaeus, 1758.

Climatic alteration affects fish survival either directly (by extreme temperature) or indirectly (by extreme precipitation). In two out of three driest years observed (1977 and 2000) since 1930 (Pakalidou and Karacosta 2018), catches exhibited a considerable decrease by 21 percentage points and 46 percentage points, respectively. With respect to precipitation, there was a turning point of the driest seasons within 1981–2000 (Pakalidou and Karacosta 2018) with a downward trend of annual rainfall (Feidas et al. 2007) that match with the five times decrease of fisheries catches during that period (Fig. 4A).

Contrarily to the above, restocking trials with species inhabiting the system (Table 5) resulted in increasing catches for that species. Restocking with *P. fluviatilis* in 1985 resulted in increasing catches two and three years afterwards (Fig. 4B), but with a subsequent decline of their preys, *A. macedonica* and *R. rutilus* (see Kleanthidis 2002). In contrast, the introduction of species originating in other freshwater systems had negative effects to the local species. This is the case for the dominance of *Silurus glanis* Linnaeus, 1758 on *Silurus aristotelis* Garman, 1890 after the accidental introduction of the former in mid-1980s (Bobori et al. 2001). Nowadays, large quantities of *L. gibbosus* has also appeared (Bobori et al. 2019), possibly resulting from accidental release from aquaria (Perdikaris et al. 2016).

Evaluation of fisheries monitoring in lakes. What is important from the presently reported study is the categorisation of the professional fishers into two categories of fishing activity; the regularly operating and irregularly operating ones. The implementation of management actions that are based on fisher's profile would facilitate the synthesis of the different activities developed by fishers and would define the evaluation of the fleet dynamics. In this context, fishing effort control measurements implemented through the license control systems would have a negligible effect on the ecosystem sustainability, because the reduction of fishing effort regardless of the level of dependence of the fishers can lead to the reduction of nominal fishing effort (abandoning fishing by irregularly operating professionals) (Tzanatos et al. 2006).

The actual impact of fisheries is also hard to be evaluated due to misreporting estimates and serious limitations in the official landing statistics. Practically, landing records in freshwaters were based on a non-mandatory declaration of the professional fishers, every two years, when they had to renew their professional license in the local fisheries office, thus, fishers probably declared lower quantities to pay lower taxes. In contrast, due to the anonymity of the interviews in the presently reported study (protecting them from being traced for tax purposes), fishers might provide more accurate catch estimates. Political instability may also severely impact the quality of fisheries data, as in our case the establishment of a military dictatorship during 1967-1974 probably led to biased lake catches (open circles in Fig. 4A) due to deliberate conceal of catches for taxation reasons and/or insignificant economic gain.

Catches from low commercially important species (i.e., *A. brama*, *Alburnus alburnus*, *A. macedonica*, and *R. rutilus*) are often deliberately or unintentionally misidentified within other fish groups due to their low market demand. Thus, the considerable decline in fisheries catches and the abrupt changes in those species' catches among different periods might not be related to ecological changes, but rather to low economic value. This is the case for *R. rutilus* that exhibited a low contribution to the total catches, even though its top predators, *E. lucius*, *A. anguilla* and *S. glanis* (see Froese and Pauly 2019), have been severely reduced or extirpated (for *S. glanis*) from the lake 30 years ago. Likewise, the

low value of the endemic species *A. macedonica* (less than €1.5 per kg), urges fishers to avoid catching it even though it is considered to be present in large quantities (Zarfdjian et al. 1990, Bobori and Economidis 2006). Thus, the use of the official catch data in freshwaters, to cover meta-analytic issues in an ecosystem-based approach (e.g., ecological indices and modelling approaches), should be considered with caution.

Considering the complete lack of knowledge regarding the catch of the recreational and illegal fisheries conducted in the lake especially in shallow waters when fish spawn, it can be assumed that the actual catches are much higher and thus the officially reported data could be very misleading. In order to counterbalance this issue, the supplementary use of historical information complemented with data collected from local knowledge can be used to provide more representative and factual information (Giovos et al. 2019). Issues impending lake fisheries future. Many problems faced by the fishers of Volvi Lake remained the same for almost 70 years (i.e., lack of investment, accidental introduction of alien species, absence of modernised vessels, low economic productivity and illegal fishing) (Ananiadis 1948, 1968) and restricted freshwater fishery to an early-stage of development. Apart from economic issues, the second most important problem is the illegal fishing and equipment theft. Recreational fishery in Greek lakes is prohibited by vessels all year round, whereas the shore-based ones are allowed (except in the month of May). Halting the illegal fishing could be accomplished if fisheries legislation is modified, taking into account the number of the most active fishers and enforcing fisheries control based upon social participation (Arlinghaus et al. 2015, Giovos et al. 2019). This would trigger professional fishers to establish self control (Zaucha et al. 2016) by contributing with their professional knowledge and experience to effective management measures acting as guardians of traditional fisheries.

An aggravating factor of the local fishery is the gradual aging of the fishers' population that has been also observed in other Greek freshwaters (i.e., in Lake Trichonis, the largest natural lake in Greece) (Roussi-Dimitriou et al. 1997) and coastal marine fisheries (Tzanatos et al. 2006). The exploitation of lakes has not been linked to the recruitment of young fishers, because the young are not willing to be engaged in the fishers' profession. The tendency to abandon the fishers' profession by the next generations reflects the lack of a long-term strategy in the fisheries sector that subsequently poses risks to the future of the inland fishery (Bobori and Economidis 2006). An uncertain future of the fisheries is also aggravated by the small number of fishers being fully dependent on fisheries, especially during periods when other professions (e.g., agriculture) are more profitable. In fact, according to a study on fishers' financial situation in Volvi Lake (Valoukas et al. 2000), the number of regularly operating fishers (those being members of the fishers' association) during the 1990s was 25, almost three times higher than today as indicated by our results (nine regularly operating fishers). This problem is enhancing the lack of stakeholder

participation in the decision-making policies and the reluctance of fishers to participate in subsidy programs.

Following certain best-practises adopted in freshwater systems almost 60 years ago, (i.e., the establishment of a prohibited fishing period for all fishing gears, the increase of minimum mesh of the net) (Table 5), a promising issue of the current fishing exploitation is the ecologically sound lake's fishing tactics, because of the use of highly selective gears (nets with a mesh size greater than 50 mm) and the subsequent limited amount of discards (almost 1% to the total catches). These initiatives safeguard the commercial stocks from growth overfishing by allowing enough juveniles to survive and spawn and reduced the impact on the small-sized endangered species (*Vimba* spp.).

#### **CONCLUSIONS**

The methodology and results presented here should optimize the status of the fisheries exploitation in the lake and could be incorporated in the decision-making process towards the improvement of the implementation of the EU Water Framework Directive 2000/60 (Anonymous 2000, Voulvoulis et al. 2017). Taking also into account that the official statistics did not present the real fishery status and/or fishing effort, the cooperation among scientists, stakeholders, authorities, and local communities must be encouraged. This would provide new insights for enhancing fisheries' monitoring and patrolling and define a typology in freshwaters based on the integration of fisheries, economic and social-cultural aspects.

### **ACKNOWLEDGEMENTS**

The study was financially supported by the Management Body of Lakes Koronia–Volvi co-financed by the European Union (ERDF: European Regional Development Fund-ERDF) and Greek Nation in the framework of the Operational Program Macedonian–Thrace 2007–2013 "Operation and management of the protected area of lakes Koronia–Volvi and Macedonian Temp". The authors also thank the two anonymous reviewers, the Associate Editor, and the Editor-in-Chief for their constructive comments that highly improve the manuscript.

# REFERENCES

Ananiadis K.I. 1948. Ta alieftika apothemata tis Boriou Elladas (Makedonia kai Thraki). [The fishing resources of northern Greece (Macedonia and Thrace) and their potential development.] Triantafyllou, Thessaloniki, Greece. [In Greek.]

Ananiadis K.I. 1968. Elliniki alieia. Dinatotites kai prooptikes anaptixis. [Greek fisheries. Prospects and perspectives of development. Kentro Programmatismou kai Ikonomikon meleton. [Centre of National Programme and Economic Research.], Athens, Greece. [In Greek.]

Anonymous 1934–1940. Statistiki peri tis en Elladi alieias; Statistique sur la Pêche en Grêce. Geniki Statistiki Iiresia tis Ellados; Statistique Générale de la Gréce, Athens, Greece. [In Greek.]

- Anonymous 1992. Council Directive 92/43/EEC of 21 May 1992 on the conservation of natural habitats and of wild fauna and flora. Official Journal of the European Communities No. L. 206/7.
- **Anonymous** 2000. Directive 2000/60/EC of the European Parliament and of the Council of 23 October 2000 establishing a framework for Community action in the field of water policy. Official Journal of the European Communities No. L 327/1.
- **Anonymous** 2010. Directive 2009/147/EC of the European Parliament and of the Council of 30 November 2009 on the conservation of wild birds. Official Journal of the European Communities No. L 20/7.
- Arthington A.H., Dulvy N.K., Gladstone W., Winfield I.J. 2016. Fish conservation in freshwater and marine realms: Status, threats and management. Aquatic Conservation: Marine and Freshwater Ecosystems 26 (5): 838–857. DOI: 10.1002/aqc.2712
- **Arlinghaus R., Tillner R., Bork M.** 2015. Explaining participation rates in recreational fishing across industrialized countries. Fisheries Management and Ecology **22** (1): 45–55. DOI: 10.1111/fme.12075
- Attou F., Arab A. 2019. Biology and ecology of the accidentally introduced bleak, *Alburnus alburnus* (Actinopterygii: Cypriniformes: Cyprinidae), in Keddara Dam Lake, Algeria. Acta Ichthyologica et Piscatoria 49 (2): 119–132. DOI: 10.3750/AIEP/02488
- **Bobori D.C., Economidis P.S.** 2006. Freshwater fishes of Greece: Their biodiversity, fisheries and habitats. Aquatic Ecosystem Health and Management **9** (4): 407–418. DOI: 10.1080/14634980601027855
- Bobori D.C., Economidis P.S., Maurakis E.G. 2001. Freshwater fish habitat science and management in Greece. Aquatic Ecosystem Health and Management 4 (4): 381–391. DOI: 10.1080/146349801317276053
- **Bobori D.C., Petriki O., Aftzi Ch.** 2019. Fish community structure in the Mediterranean temperate Volvi Lake at two different stages of pumpkinseed invasion: Are natives in threat? Turkish Journal of Fisheries and Aquatic Science **19** (12): 1039–1048. DOI: 10.4194/1303-2712-v19 12 06
- Bobori D.C., Psaltopoulou Ch. 2012. Odigos psarion Ethnikou Parkou Limnon Koronias-Bolvis kai Makedonikon Tempon. [Fish guide of the National Park of lakes Koronia–Volvi and Macedonian Tempes.] Foreas Diachirisis Limnon Koronias-Bolvis [Management Authority of lakes Koronia–Volvi], Lagadas, Greece. [In Greek.]
- **Bobori D.C, Salvarina I., Michaloudi E.** 2013. Fish dietary patterns in the eutrophic Lake Volvi (east Mediterranean). Journal of Biological Research—Thessaloniki **19**: 139–149.
- Castellanos-Galindo G.A., Cantera J.R., Espinosa S., Mejía-Ladino L.M. 2011. Use of local ecological knowledge, scientist's observations and grey literature to assess marine species at risk in a tropical eastern Pacific estuary. Aquatic Conservation: Marine and Freshwater Ecosystems 21 (1): 37–48. DOI: 10.1002/aqc.1163

- Catsadorakis G., Papadopoulou E., Petrakos M., Koutseri I. 2018. Status of fisheries at Megali Prespa Lake and Mikri Prespa Lake, Greece, based on a census of fishermen's opinions. Environment and Ecology Research 6 (6): 583–592. DOI: 10.13189/eer.2018.060608
- Chouliariakis M. 1988. Exelixis tou plithismou agrotikon perioxon tis Ellados, 1921–1971. [Development in the population of rural areas in Greece, 1921–1971.] Ethniko Kentro Kinonikon Erevnon. [National Centre for Social Research.] Athens, Greece. [In Greek.]
- **DeCelles G.R., Martins D., Zemeckis D.R., Cadrin S.X.** 2017. Using fishermen's ecological knowledge to map Atlantic cod spawning grounds on Georges Bank. ICES Journal of Marine Science **74** (6): 1587–1601. DOI: 10.1093/icesjms/fsx031
- Eckert L.E., Ban N.C., Frid A., McGreer M. 2018. Diving back in time: Extending historical baselines for yelloweye rockfish with indigenous knowledge. Aquatic Conservation: Marine and Freshwater Ecosystems 28 (1): 158–166. DOI: 10.1002/aqc.2834
- **Feidas H., Noulopoulou Ch., Makrogiannis T., Bora-Senta E.** 2007. Trend analysis of precipitation time series in Greece and their relationship with circulation using surface and satellite data: 1955–2001. Theoretical and Applied Climatology **87** (1–4): 155–177. DOI: 10.1007/s00704-006-0200-5
- **Freyhof J., Brooks E.** 2011. European red list of freshwater Publications office of the European Union, Luxembourg.
- **Froese R., Pauly D.** (eds.) 2019. FishBase. [Version 02/2019] http://www.fishbase.org
- Gantidis N., Pervolarakis M., Fytianos K. 2007. Assessment of the quality characteristics of two lakes (Koronia and Volvi) of N. Greece. Environmental Monitoring Assessment 125 (1–3): 175–181. DOI: 10.1007/s10661-006-9250-5
- Giovos I., Stoilas V.-O., Al-Mabruk S.A.A., Doumpas N., Marakis P., Maximiadi M., Moutopoulos D., Kleitou P., Keramidas I., Tiralongo F., de Maddalena A. 2019. Integrating local ecological knowledge, citizen science and long-term historical data for endangered species conservation: Additional records of angel sharks (Chondrichthyes: Squatinidae) in the Mediterranean Sea. Aquatic Conservation: Marine and Freshwater Ecosystems 29 (6): 881–890. DOI: 10.1002/aqc.3089
- Gordon L.J., Steffen W., Jönsson B.F., Folke C., Falkenmark M., Johannessen Å. 2005. Human modification of global water vapor flows from the land surface. Proceedings of the National Academy of Sciences of the United States of America 102 (21): 7612–7617. DOI: 10.1073/pnas.0500208102
- Hallwass G., Lopes P.F., Juras A.A., Silvano R.A.M. 2013. Fishers' knowledge identifies environmental changes and fish abundance trends in impounded tropical rivers. Ecological Applications 23 (2): 392–407. DOI: 10.1890/12-0429.1
- Hering D., Borja A., Carstensen J., Carvalho L., Elliott M., Feld C.K., Heiskanen A.-S., Johnson R.K., Moe

- **J., Pont D., Solheim A.L., van de Bund W.** 2010. The European Water Framework Directive at the age of 10: A critical review of the achievements with recommendations for the future. Science of the Total Environment **408** (19): 4007–4019. DOI: 10.1016/j. scitotenv.2010.05.031
- **Hind E.J.** 2015. A review of the past, the present, and the future of fishers' knowledge research: A challenge to established fisheries science. ICES Journal of Marine Science **72** (2): 341–358. DOI: 10.1093/icesjms/fsu169
- Jones J.G. 1979. A guide to methods for estimating microbial numbers and biomass in fresh water. Freshwater Biological Association, Scientific Publication, UK.
- **Kaiserli A., Voutsa D., Samara C.** 2002. Phosphorus fractionation in lake sediments—Lakes Volvi and Koronia, N. Greece. Chemosphere **46** (8): 1147–1155. DOI: 10.1016/S0045-6535(01)00242-9
- **Leeney R.H., Poncelet P.** 2013. Using fishers' ecological knowledge to assess the status and cultural importance of sawfish in Guinea-Bissau. Aquatic Conservation: Marine and Freshwater Ecosystems **25** (3): 411–430. DOI: 10.1002/aqc.2419
- Markovic D., Carrizo S.F., Kärcher O., Walz A., David J.N.W. 2017. Vulnerability of European freshwater catchments to climate change. Global Change Biology 23 (9): 3567–3580. DOI: 10.1111/gcb.13657
- Mourkidis G. 1986a. I limnes tis Borias Elladas III. Chrisi tis gis kai to fortio tis lekanis aporois ton limnon Koronia kai Bolvi. [The lakes of the northern Greece III. The use of land and the load of nutrients in the watershed of the lakes Koronia and Volvi.] Idikes ekdosis epistimonis epetiridas tmimatos Geoponias tis scholis geotechnikon epistimon 6: 217–235. [In Greek with English summary.]
- Mourkidis G. 1986b. I limnes tis Borias Elladas IV. [The lakes of the northern Greece IV. The use of land and the load of nutrients in the watershed of the lakes Koronia and Volvi.] Idikes ekdosis epistimonis epetiridas tmimatos Geoponias tis scholis geotechnikon epistimon 6: 239–249. [In Greek Greek with English summary.]
- Mourkidis G.A., Tsichritzis G.E., Tsiouris S.E., Menginsoglou O. 1978. I limnes tis Borias Elladas I. Bathmos eftrofismou. [Northern Greece lakes, I. Degree of eutrophication.] Idikes ekdosis epistimonis epetiridas tmimatos Geoponias tis scholis geotechnikon epistimon 21: 93–132. [In Greek with English summary.]
- **Moustaka-Gouni M.** 1988. The structure and dynamics of the phytoplankton assemblages in Volvi Lake, Greece. I. Phytoplankton composition and abundance during the period March 1984–March 1985. Archiv für Hydrobiologie **112**: 251–264.
- **Moutopoulos D.K., Stergiou K.I.** 2011. The evolution of Greek fisheries during the 1928–1939 period. Acta Adriatica **52** (2): 183–200.

- Moutopoulos D.K., Stoumboudi M.Th., Ramfos A., Tsagarakis K., Gritzalis K.C., Petriki O., Patsia A., Barbieri R., Machias A., Stergiou K.I., Bobori D.C. 2018. Food web modelling on structure and functioning of a Mediterranean lentic system. Hydrobiologia 822 (1): 259–283. DOI: 10.1007/s10750-018-3685-x
- Pakalidou N., Karacosta P. 2018. Study of very long-period extreme precipitation records in Thessaloniki, Greece. Atmospheric Research 208: 106–115. DOI: 10.1016/j.atmosres.2017.07.029
- Perdikaris C., Ergolavou A., Gouva E., Nathanailides C., Chantzaropoulos A., Paschos I. 2012. *Carassius gibelio* in Greece: The dominant naturalized invader of freshwaters. Review of Fish Biology and Fisheries 22 (1): 17–27. DOI: 10.1007/s11160-011-9216-8
- Perdikaris C., Konstantinidis E., Georgiadis C., Kouba A. 2017. Freshwater crayfsh distribution update and maps for Greece: Combining literature and citizenscience data. Knowledge and Management of Aquatic Ecosystems 418: e51. DOI: 10.1051/kmae/2017042
- Perdikaris C., Koutsikos N., Vardakas L., Kommatas D., Simonović P., Paschos I., Detsis V., Vilizzi L., Copp G.H. 2016. Risk screening of non-native, translocated and traded aquarium freshwater fishes in Greece using Fish Invasiveness Screening Kit. Fisheries Management and Ecology 23 (1): 32–43. DOI: 10.1111/fme.12149
- Rosa R., Carvalho A.R., Angelini R. 2014. Integrating fishermen knowledge and scientific analysis to assess changes in fish diversity and food web structure. Ocean and Coastal Management 102 (Part A): 258–268. DOI: 10.1016/j.ocecoaman.2014.10.004
- Roussi-Dimitriou A., Dimitriou E., Kaspiris P. 1997. Kinonika charactiristika alieon kai domi aliephtikou stolou ton limnon Trichonida kai Lisimachia. [Fisherman's social character, fishing fleet structure and fishery production of lakes Lysimachia-Trichonida.] P. 9. In: Exelixis Ston Tomea Alieias 8° Panellínio Synedrio Ihthyológon [Proceedings of 8th Panhellenic Conference of Ichthyologists.], 25–28 September 1997, Thessaloniki, Greece. [In Greek.] http://psid.bio.auth.gr/wp-content/uploads/files/archive/08/08\_Ichthyology Proceedings 1997 Thessaloniki.pdf
- Sáenz-Arroyo A., Roberts C.M., Torre J., Carinño-Olvera M. 2005. Using fishers' anecdotes, naturalists' observations and grey literature to reassess marine species at risk: The case of the gulf grouper in the Gulf of California, Mexico. Fish and Fisheries 6 (2): 121–133. DOI: 10.1111/j.1467-2979.2005.00185.x
- **Serbetis Ch.** 1948. I kata to 1947 katastasis tis ellinikis alieias. [The situation of the Greek fishery in 1947.] Deltio ergastiriou aliephtikon erevnon **1948**: 87–93. [In Greek with English abstract.]
- **Strickland J.D.H., Parsons T.R.** 1972. A practical handbook of seawater analysis. 2nd edn. Bulletin of the Fisheries Research Board of Canada No. 167.
- Thurstan R.H., Buckley S.M., Ortiz J.C., Pandolfi J.M. 2016. Setting the record straight: Assessing the reliability

- of retrospective accounts of change. Conservation Letter **9** (2): 98–105. DOI: 10.1111/conl.12184
- Tiralongo F., Lillo A.O., Tibullo D., Tondo E., Lo Martire C., D'Agnese R., Macali A., Mancini E., Giovos I., Coco S., Azzurro E. 2019. Monitoring uncommon and non-indigenous fishes in Italian waters: one year of results for the AlienFish project. Regional Studies in Marine Science 28: e100606. DOI: 10.1016/j.rsma.2019.100606
- **Tsakakis Sp.** 1950. I alieia en elladi. [Fisheries in Greece.] Pp. 1479–1484. *In*: Ekdosis tis egkyklopedikis epitheorisis. [Newer encyclopaedic dictionnaire.] 7. Helios, Athens, Greece. [In Greek.]
- Tzanatos E., Dimitriou E., Papaharisis L., Roussi A., Somarakis S., Koutsikopoulos C. 2006. Principal socio-economic characteristics of the Greek small-scale coastal fishermen. Ocean and Coastal Management 49 (7–8): 511–527. DOI: 10.1016/j. ocecoaman.2006.04.002
- Valoukas V.A., Kiritsi S., Economidis G.B. 2000. Ektimisi tis paragogis ana neoiserchomeno (Y/R) gia ton plithismo tis lestias (*Abramis brama*) sti limni Bolvi. [Fishing in lakeVolvi. Hearing study of the financial characteristics from it.] Pp. 95–96. *In*: 9° Panellínio Synedrio Ihthyológon [Proceedings of 9th Panhellenic Ichthyológical Congress.], 20–23 January 2000, Messolonghi, Greece. [In Greek with English Abstrract.] *http://psid.bio.auth.gr/wp-content/uploads/files/archive/09/09\_Ichthyology\_Proceedings 2000 Mesolongi.pdf*
- Vanderploeg H.A., Ludsin S.A., Ruberg S.A., Höök T.O., Pothoven S.A., Brandt S.B., Lang G.A., Liebig J.R., Cavaletto J.F. 2009. Hypoxia affects spatial distributions and overlap of pelagic fish,

- zooplankton, and phytoplankton in Lake Erie. Journal of Experimental Marine Biology and Ecology **381** (Suppl. 1): S92–S107. DOI: 10.1016/j. jembe.2009.07.027
- Vogiatzis V.P., Portalios I., Patsadeli I. 1983. Schedio anaptixis paralimnion periochon Koronias-Bolvis (Nomou Thessalonikis) [Plan for the development of Volvi and Koronia lake areas.] Ipiresia Periferiakis Anaptixis Ipourgio Boriou Elladas. [Regional Development Services of Central and Western Macedonia, Ministry of Northern Greece], Thessaloniki, Greece. [In Greek.]
- Voulvoulis N., Arpon K.D., Giakoumis T. 2017. The EU Water Framework Directive: From great expectations to problems with implementation. Science of the Total Environment 575: 358–366. DOI: 10.1016/j. scitotenv.2016.09.228
- Wetzel R.G. 2001. Lake and river ecosystems. 3rd edn. Academic Press, San Diego CA, USA.
- **Zar J.H.** 2010. Biostatistical analysis. 5th edn. Prentice-Hall/Pearson, Upper Saddle River, NJ, USA.
- Zarfdjian M., Vranovský M., Economidis P.S. 1990. Les invertébrés planctoniques du lac Volvi (Macédoine, Grèce). Internationale Revue der gesamten Hydrobiologie und Hydrographie 75 (3): 403–412. DOI: 10.1002/iroh.19900750309
- Zaucha J., Conides A., Klaoudatos D., Norén K. 2016. Can the ecosystem services concept help in enhancing the resilience of land-sea social-ecological systems? Ocean and Coastal Management 124: 33–41. DOI: 10.1016/j.ocecoaman.2016.01.015

Received: 1 August 2019 Accepted: 17 November 2019 Published electronically: 1 March 2020